#### Oxford City Planning Committee Presentation

Reference Number: 23/00272/FUL

Site Address: 152 London Road Headington, Oxford



www.oxford.gov.uk



ω

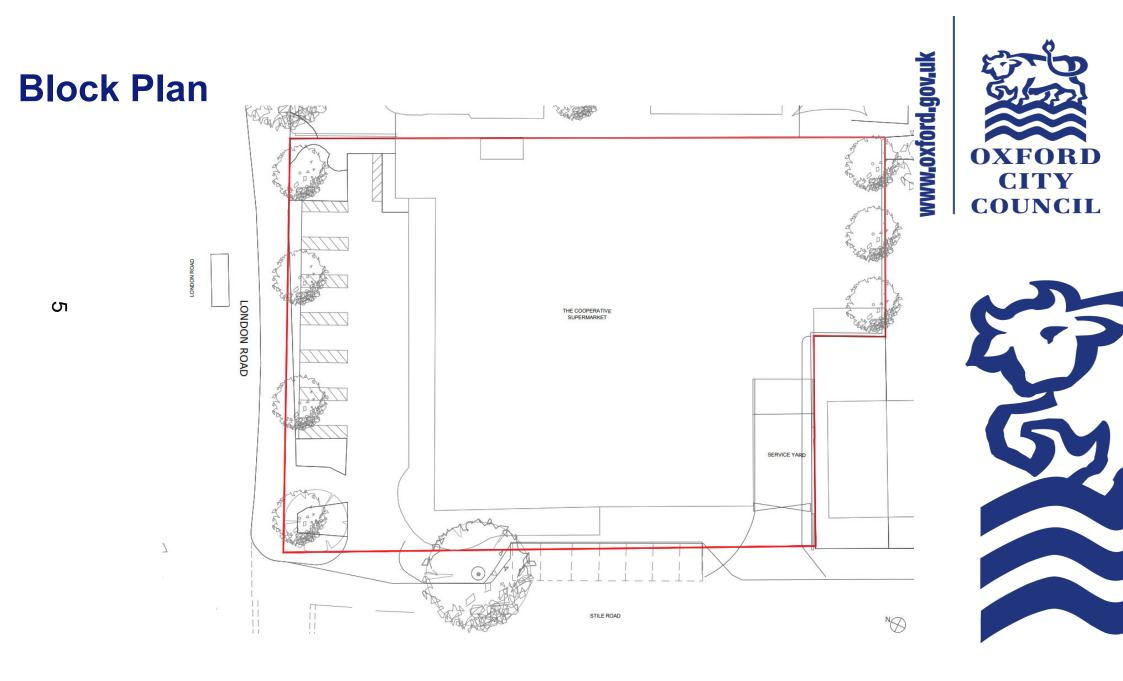





# www.oxford.gov.uk



**Site Plan** 



## **Aerial View**







σ

#### **Stile Road entrance**



v.oxford.gov.uk



#### **Stile Road entrance**



oxford.gov.uk



#### **London Road Photo**





www.oxford.gov.uk




ဖ

#### **London Road Photo**



OXFORD CITY COUNCIL

#### **London Road Photo**



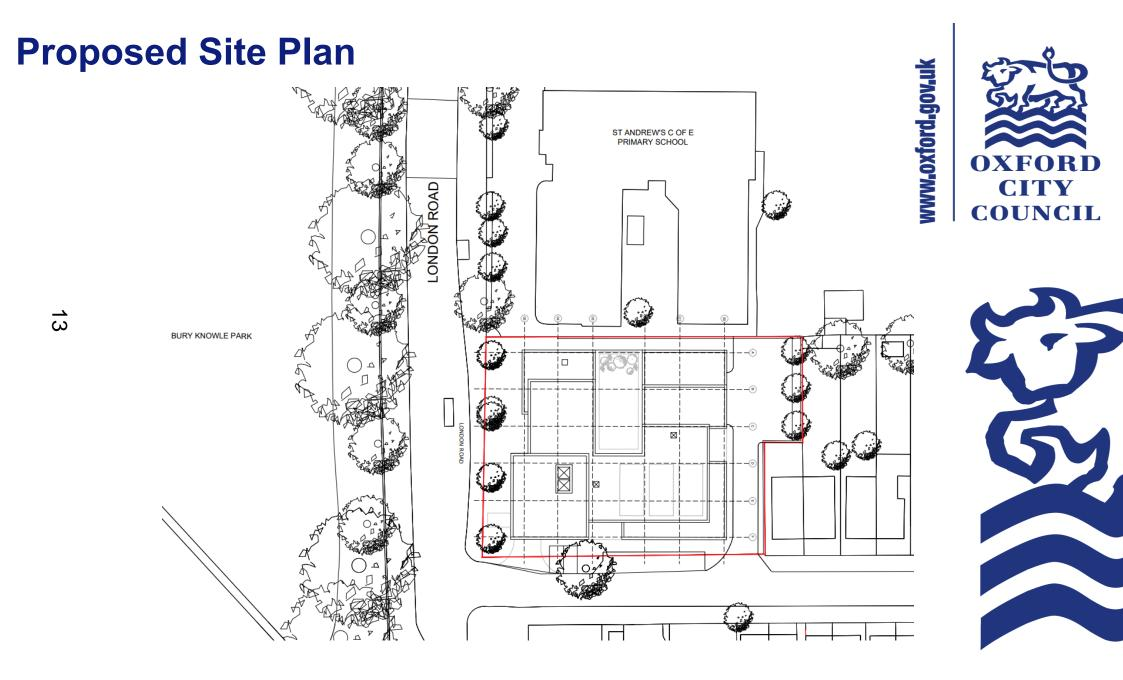
#### **Stile Road Photo**

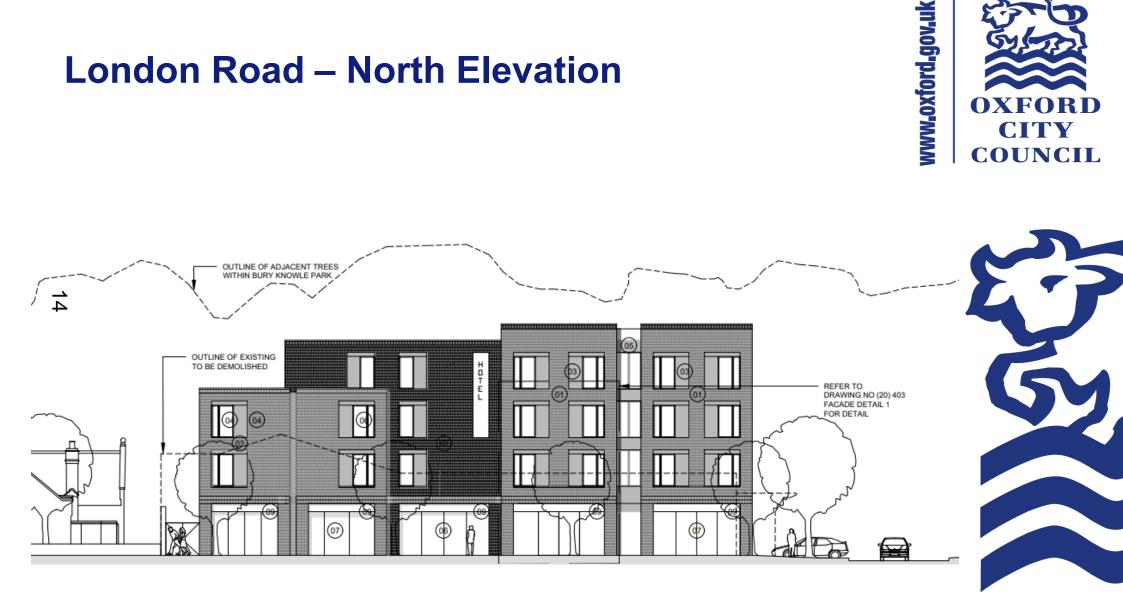




www.oxford.gov.uk







OXFORD CITY

## **London Road – North Elevation**

#### **Stile Road - West Elevation**



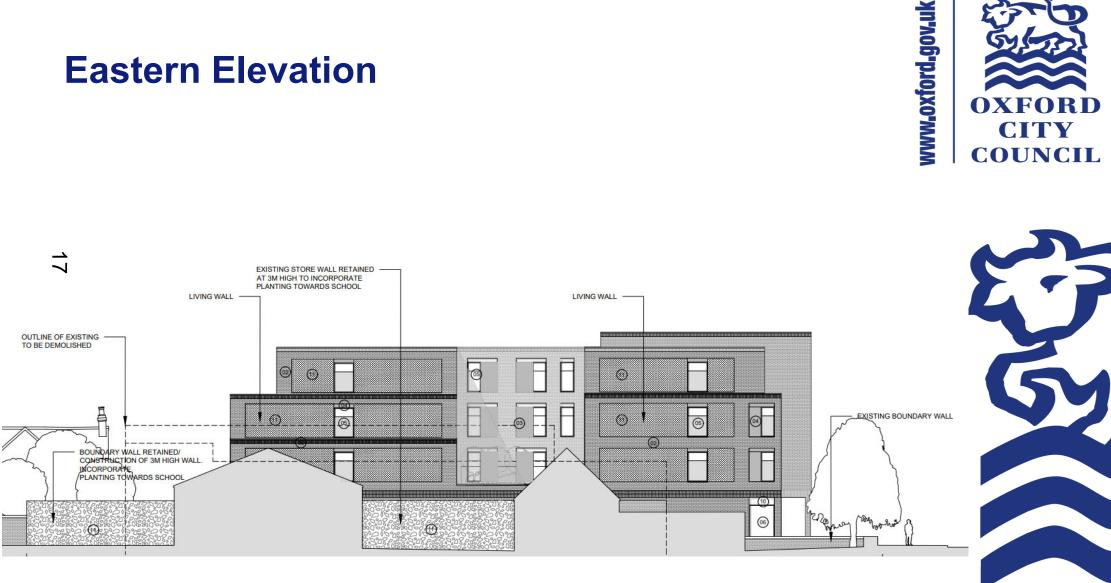
www.oxford.gov.uk





#### **Southern Elevation**





#### **Eastern Elevation**



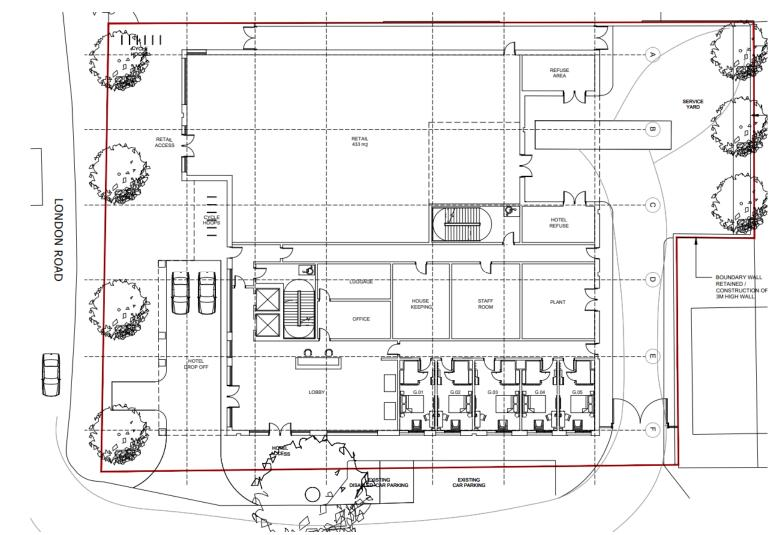
**Internal Sections** 



www.oxford.gov.uk

#### 19 OUTLINE OF EXISTING TO BE DEMOLISHED ........................ OUTLINE OF EXISTING -TO BE DEMOLISHED 03 62 (3) 02 A п RESTAURANT KITCHEN RETAIL

## **Internal Sections**



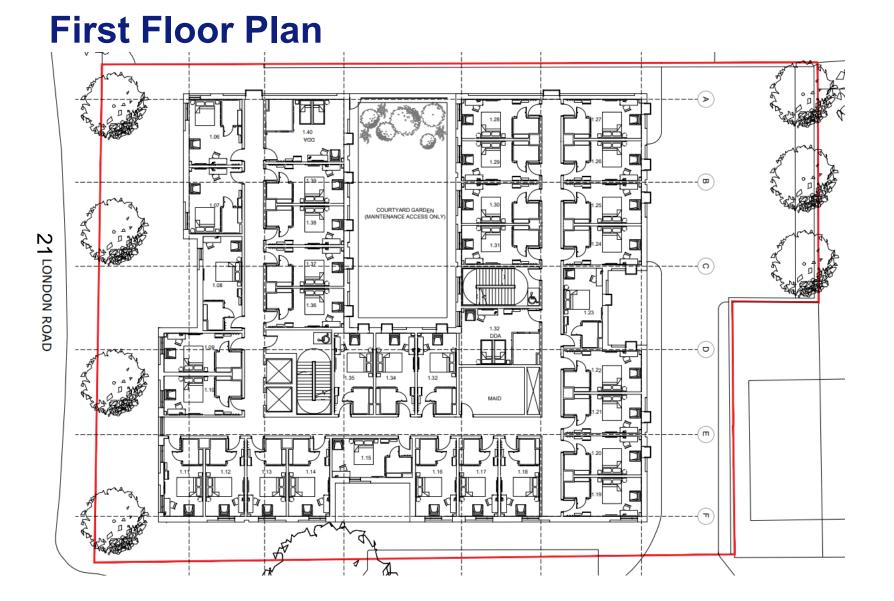
**Ground Floor Plan** 



www.oxford.gov.uk



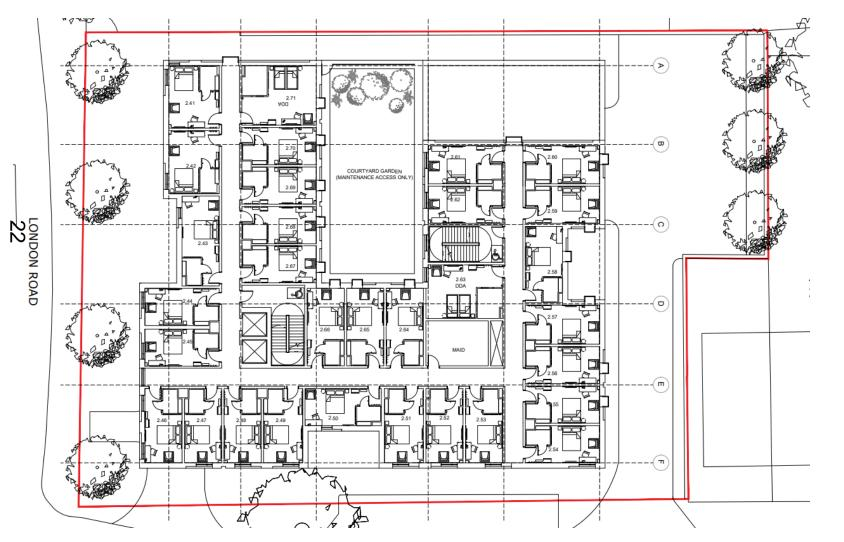
20







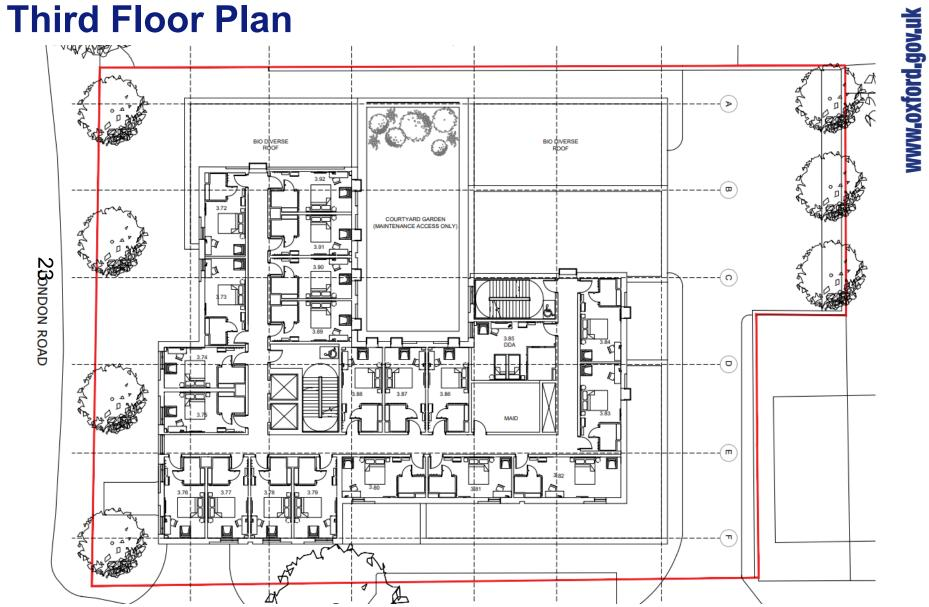




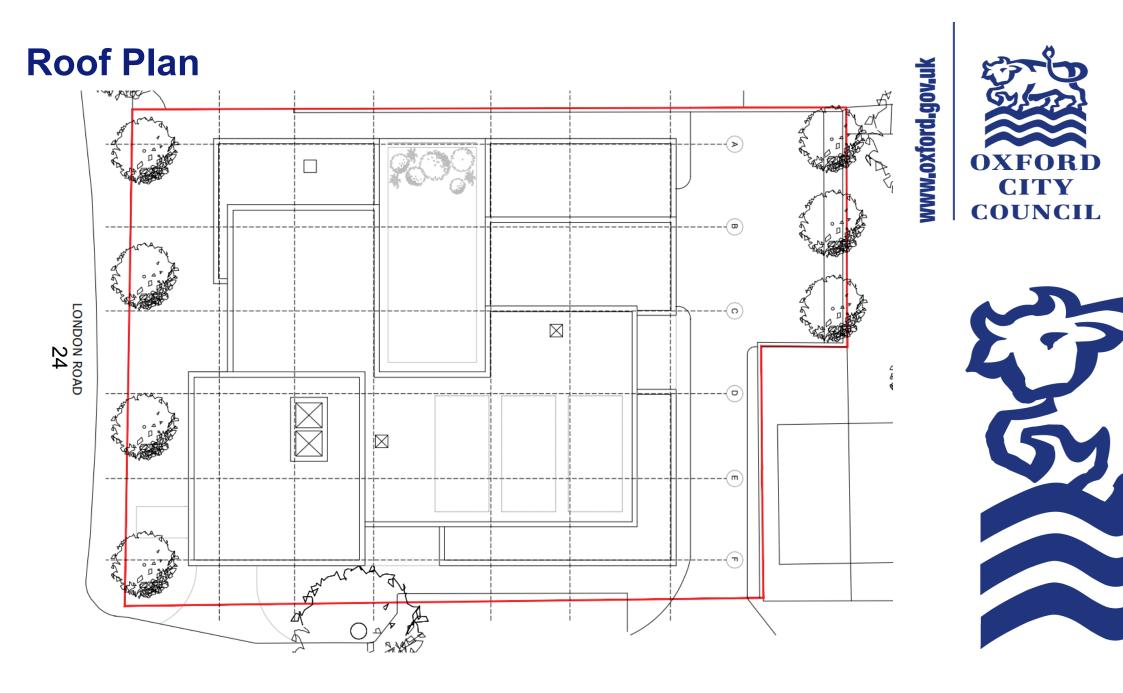


www.oxford.gov.uk




































This page is intentionally left blank